## Annainin (Guide) Recommended

**Gourmet Spots** 

On the mountainside area you will find many Italian, French and other stylish Western-style restaurants. Below is information about restaurants you can find on this route recommended by our guide.



#### Sankaku Market

Lcated very close to Otaru Station, the market has several slopes, just what you'd expect in a hilly town like this. The market restaurant is found here.

1 3-10-16 Inaho

**8:00-17:00** 

\*\* +81-134-31-5557

体 Varies by store.

### M A P **%2**

#### **Trattoria Confortevole**

The restaurant offers pasta made of 100% Hokkaido wheat & homemade desserts.

1-20-1 Tomioka **\*\*** +81-134-22-1156 (Lunch) 11:30-14:30 [Dinner] 17:30-21:00

休 Thursdays

# **%3**

#### **Otaru Milk Plant**

Well-known for its "soft cream" (soft serve). Ideal for a snack.

2-12-13 Hanazono **\*\*** +81-134-22-5192 (early April-September] 11:00-18:00 [October-early November] 11:00-17:30

休 No holidays (Open: early April-early November)

**%**Opens from 10:30 am on Saturdays, Sundays and public holidays



### MAF **%**4

#### **Otaru Muse**

This beautifully candlelit, western-inspired restaurant is very popular for its signature dish, dry-aged beef hamburg steak simmered in a savoury sauce.

1-11-7 Inaho 🛱 +81-134-31-6300

(Lunch] 11:00-14:30 (L.O.14:00) [Dinner] 17:00-20:30

体 Mondays (or Tuesday when Monday is a public holiday)

## **%5**

### **Hachi's Home Roasted Coffee Shop**

Popular for its fresh home roasted coffee, bread, and cakes.

public holiday)

【Symbol explanation】 ★ Address □ Tel. ○ Business hours Regular holidays

## Your guides on this course



The Jigokuzaka or "hell slope" found on this course is also known as a "gourmet slope". When you feel tired walking up the hill, take a break at one of the popular cafes here. When hungry, there's well-known restaurant waiting. The superb view great food will bring pleasure to both body and soul.

"Otaru Annainin (quide)" Meister Ms. Kondo



When walking this course, you may encounter landscapes that resemble famous paintings of Zensaku Nakamura or Zen'yu Sato. Enjoy this beautiful scenery that many famous painters fell in love with, and try to find your favorite landscape.

"Otaru Annainin (quide)" Meister Mr. lwasaki

## **Otaru City Hall Tourism Promotion Office**

4-3 Minatomachi, Otaru, Hokkaido 047-0007 TEL +81-134-32-4111(ex.7450) FAX +81-134-27-8600 [E-mail] kanko@city.otaru.lg.jp [URL] https://www.city.otaru.lg.jp/

%Created: May 2009 Revised: March 2025



then look back, you'll see beautiful sceneries such as sailing ships in the blue ocean or hazed Mashike mountain range. Also at the bottom of hills, you can enjoy the historic buildings which were built when Otaru was prospered as a commercial city in Hokkaido.

## Hill Course Starting Point and Access Information tourist information center

# MAP ① Otaru station

The entrance faces National Route 5, with a bus terminal and a taxi stand right in front. There is a tourist information center inside the station building where you can get tourist guide maps and information.

1 2-22-15 Inaho

\*\* +81-134-22-0771 (Otaru Station)

+81-134-29-1333 (Otaru Station Tourist Information Center)

Line: JR Hakodate Line

**First & Last Train for Sapporo:** First 5:38, Last 23:09 (as of March 1, 2025)

○ **Nearest Building:** Nagasakiya Otaru Store, Sanbiru Square

Nearest Bus Stop: Otaru Station, Otaru Ekimaedori

☆Access:

① From JR New Chitose Airport Station, 1 hour 13 minutes at the shortest by Special Rapid Airport / Rapid Airport Train. 33 minutes at the shortest from JR Sapporo Station.

2 From Sapporo Station, about 1 hour by Chuo-bus "Otaru Express".







MAP 🙆 Funamizaka Slope

Funamizaka Slope which has 15% grade is one of the most steepest slope roads in Otaru.





MAP 3 Otaru Catholic Church

The church with a red spire on a sunny day looks like a fabulous painting.

20-minute Walk



MAP 4 Otaru University of Commerce

The only national university in Otaru and it's located on the top of Jigokuzaka slope. Famous novelist Sei Ito and Takiji Kobayashi learnt there.

35-minute Walk



MAP 6 Otaru Civic Auditorium

Built in 1911 when the Japanese crown prince at the time visited to stay.

5-minute Walk



MAP 6 Otaru Park

Opened in 1893. It's a good place to enjoy cherry blossom and azalea in spring, wisteria trellis in the beginning of summer and red leaves in autumn.

20-minute Walk



MAP 7 Suitengu Shrine

It's located at the top of the hill and you can look over the Otaru harbor.

20-minute Walk

MAP (3) JR Minami Otaru Station



A station for Horonai Railway which was opened in 1880 as the first railway in Hokkaido. It was named Kaiuncho Station and changed to the current name Minami Otaru Station in 1920.



Otaru General Hospital

**%**5

Otaru Futaba High School



Former Forer Kaiyoutei 🔷

Sanbongizaka Slope

Marchen Crossroads

壸

The Former Kyosei Company (Otaru Orgel Doh Main Building)

Sakaimachidori Street Former Kyosei Company (Kitaichi Glass Sango-kan)

※For information about the Sakaimachi area, please refer to a tourist guide map.

Former

Itaya Residence

Otaru Post Office

Otaru Anglican Church

Suitengu Shrine

Gaijinzaka Slope

17

Former Mitsui Bank Otaru Branch Otaru Canal

Otaru Art Base

Otaru Bine

Otaru Branch)

Otaru Canal Terminal (Former Mitsubishi Bank,



Seiryo Junior High School

Koyasan Shingonshu

Funamizaka Slope

Ħ

Ryugu Shrine

Nikkoin Temple


**Discover** 

P

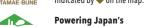
Slow

Walking

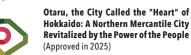
Cours











Indicated by on the map.